

Survival, Growth and Reproduction of Non-Native Nile Tilapia II: Fundamental Niche Projections and Invasion Potential in the Northern Gulf of Mexico

Michael R. Lowe^{1*}, Wei Wu¹, Mark S. Peterson¹, Nancy J. Brown-Peterson¹, William T. Slack², Pamela J. Schofield³

1 Department of Coastal Sciences, University of Southern Mississippi, Ocean Springs, Mississippi, United States of America, 2 United States Army Engineer Research and Development Center, Waterways Experiment Station, Vicksburg, Mississippi, United States of America, 3 United States Geological Survey, Southeast Ecological Science Center, Gainesville, Florida, United States of America

Abstract

Understanding the fundamental niche of invasive species facilitates our ability to predict both dispersal patterns and invasion success and therefore provides the basis for better-informed conservation and management policies. Here we focus on Nile tilapia (Oreochromis niloticus Linnaeus, 1758), one of the most widely cultured fish worldwide and a species that has escaped local aquaculture facilities to become established in a coastal-draining river in Mississippi (northern Gulf of Mexico). Using empirical physiological data, logistic regression models were developed to predict the probabilities of Nile tilapia survival, growth, and reproduction at different combinations of temperature (14 and 30°C) and salinity (0-60, by increments of 10). These predictive models were combined with kriged seasonal salinity data derived from multiple longterm data sets to project the species' fundamental niche in Mississippi coastal waters during normal salinity years (averaged across all years) and salinity patterns in extremely wet and dry years (which might emerge more frequently under scenarios of climate change). The derived fundamental niche projections showed that during the summer. Nile tilapia is capable of surviving throughout Mississippi's coastal waters but growth and reproduction were limited to river mouths (or upriver). Overwinter survival was also limited to river mouths. The areas where Nile tilapia could survive, grow, and reproduce increased during extremely wet years (2-368%) and decreased during extremely dry years (86-92%) in the summer with a similar pattern holding for overwinter survival. These results indicate that Nile tilapia is capable of 1) using saline waters to gain access to other watersheds throughout the region and 2) establishing populations in nearshore, low-salinity waters, particularly in the western portion of coastal Mississippi.

Citation: Lowe MR, Wu W, Peterson MS, Brown-Peterson NJ, Slack WT, et al. (2012) Survival, Growth and Reproduction of Non-Native Nile Tilapia II: Fundamental Niche Projections and Invasion Potential in the Northern Gulf of Mexico. PLoS ONE 7(7): e41580. doi:10.1371/journal.pone.0041580

Editor: Brian R. MacKenzie, Technical University of Denmark, Denmark

Received March 6, 2012; Accepted June 24, 2012; Published July 27, 2012

This is an open-access article, free of all copyright, and may be freely reproduced, distributed, transmitted, modified, built upon, or otherwise used by anyone for any lawful purpose. The work is made available under the Creative Commons CCO public domain dedication.

Funding: None of the work in this manuscript was funded directly. Funding for previous aspects of this study were provided by the United States Fish and Wildlife Service (Region 4) and the United States Geological Survey Invasive Species Program. MRL was funded through a departmental fellowship through the Department of Coastal Sciences at the University of Southern Mississippi. The funders had no role in study design, data collection and analysis, decision to publish, or preparation of the manuscript.

1

Competing Interests: The authors have declared that no competing interests exist.

* E-mail: michael.lowe@eagles.usm.edu

Introduction

Aquaculture is the fastest growing food-production sector in the world and is viewed as a viable solution to global nutritional deficiencies and poverty [1,2]. Given the declining status of wild fish stocks [3], aquaculture may one day surpass capture fisheries in terms of food-fish production [2]. Despite the economic contributions of aquaculture and potential for mitigating environmental impacts [4], aquaculture does not operate in a vacuum [5] and the same traits that make species desirable for production also lend to their potential as an invasive species [6,7]. After habitat modification, invasive species are among the largest threats to freshwater and marine fish biodiversity [8,9]. Despite a growing understanding of the consequences of biological invasions [10–13] the number of invasive species [14,15] resulting from aquaculture suggests that there is a trade-off that favors economic benefit over the potential impacts of culturing non-native species [16].

Nile tilapia (Oreochromis niloticus Linnaeus, 1758), a secondary freshwater teleost native to the Nilo-Sudanian ecoregion of Africa [17], is one of the most widely cultured species globally and has been introduced to at least 85 countries [18,19]. Nile tilapia is capable of rapid adaptation [20] and shows a wide range of biological responses to environmental conditions [21,22]. Further, many cultured tilapiine fishes have been genetically enhanced for the purpose of increased production; thus their response to local environmental conditions, once escaped, may be less predictable [23,24]. Therefore, it is invalid to assume that environmental constraints prevent the establishment and dispersal of this highly cultured species. For example, it was assumed that the escaped Nile tilapia from aquaculture facilities in coastal Mississippi would not survive through a temperate winter. However, Nile tilapia has become established in coastal Mississippi [7,25] and its eradication may not be feasible [26,27]. Further, the spread of established Nile tilapia does not appear to be limited by salinity as Schofield et al. [22] found Nile tilapia from Mississippi could survive, grow, and reproduce in elevated salinity during summer although overwinter survival occurred up to a salinity of 10. Given these important demographics, it was hypothesized that not only do the waters of the Mississippi Sound (hereafter Sound) provide suitable habitat for Nile tilapia to complete all facets of their life history, but also act as a 'salt-bridge' [28], whereby Nile tilapia can gain access to other freshwater systems by moving through saline waters, potentially facilitating its spread to other freshwater systems throughout the northern Gulf of Mexico (GOM).

The invasion process is defined by a progression of stages (e.g., introduction, establishment, and spread) that are both biologically and environmentally filtered at each step [29,30]. Once an invasive species becomes established, regional patterns in abiotic variables become the principal driver of spread. The growing effort to model the distribution and potential spread of invasive species following establishment [31-34] has highlighted the need for a proactive, predictive approach to invasive species management [35]. Species distribution models (SDM) based on ecological niche theory have emerged as a common approach to predicting species' ranges [36]. Though powerful tools, SDMs are based on observational data (e.g., presence/absence) and tend to underperform with small sample size [37,38]. As a result, a more prudent approach is to use the fundamental niche of 'data poor' taxa (e.g., recently established invasive species) to mechanistically predict the potential distribution of an organism based on physiological constraints. Models based on the fundamental niche not only help understand the contemporaneous distribution of an organism in the present climate [36], but also allow the prediction of future distributions under climate change scenarios [39].

Current climate predictions from 16 General Circulation Models downscaled to the northern GOM suggest that air temperature will increase from 2.5-5.9°C in summer, and 1.4-4.5°C in winter from 2070-2099 compared to 1961-1990 under the A2 emission scenario in World Climate Research Programme's Coupled Model Intercomparison Project phase 3 multi-model dataset [40]. Concomitantly, regional precipitation is projected to vary between -28% to 32% in the summer and -48% to 18% in winter. While increasing temperature will likely favor the survival, growth, and reproduction of Nile tilapia [41,42], the uncertainty surrounding precipitation makes predicting the effect of regional salinity on population spread more problematic.

The objectives of this study are to: 1) develop a predictive model of Nile tilapia survival, growth, and reproduction derived from our earlier research [22]; 2) project the species' fundamental niche in the Sound by integrating spatial environmental data (see Figure 1) with the predictive model; 3) project the potential pathways that an established population of Nile tilapia might use to invade other drainages throughout coastal Mississippi and the GOM; and 4) examine how future climate variability may affect the distribution of Nile tilapia. See (Figure S1) for a detailed diagram of our quantitative approach.

Results

We were able to find a finite estimate for all of our model parameters using the FLR with penalized maximum likelihood estimation. All intercept and slope estimates were significantly different from zero for all models (Table 1; WALD, all pvalues≤0.008) and the probability of a positive outcome for all biological response (i.e., survival, growth, and reproduction) variables was inversely related to salinity (Table 1; negative slope (b) for all models) in both the summer and winter (Figure 2). Further, all models with salinity as a covariate were statistically

more reliable than the intercept only models (Table 1; LRT, all pvalues≤0.0002) indicating that each model's predictive ability was significantly enhanced by the inclusion of salinity as a covariate.

The final semivariogram models fit to the observed salinity data were chosen based on the lowest sum of squared errors among the exponential, spherical, and Gaussian models (Table 2). Normal salinity years were less variable (shown in total sill) than either wet or dry years during both seasons, due to smoothing of extreme salinity values with high (wet years) or low (dry years) river discharge. Micro-scale variability (i.e., nugget effect) in salinity patterns was generally greatest during periods of high river discharge (i.e., winter and wet years) compared to low discharge periods (i.e., summer and dry years). During normal years (Figures S3A and S4A), salinity generally increased from west to east throughout the Sound, was lowest in the bays and estuaries near river mouths and greatest in areas with minimal freshwater input (e.g., offshore barrier islands and saltmarshes of eastern Mississippi) and areas associated with major ship channels (Gulfport and Pascagoula). Further, salinity was greater in the summer (Figure S3A) than in the winter (Figure S4A). While these spatial and seasonal patterns were consistent for both wet (Figures S3B and S4B) and dry years, overall salinity (Figures S3C and S4C) decreased and increased, respectively, within the Sound during these periods.

During normal summer salinity conditions, the probability of survival was high throughout the Sound (Figure S5A). However, the probabilities of positive growth (Figure S4B), reproduction (Figure S5C), and winter survival (Figure S6) decreased from inshore to offshore. Though Nile tilapia can survive throughout the Sound in the summer, growth and reproduction are limited to nearshore and low salinity habitats (Figure 3A), respectively. In the winter, survival is restricted to upper estuaries and rivers where salinity is typically <10 (Figure 4A). During extremely wet and dry years, the areal coverage of summer survival habitat did not change (Figures 3B, 3C; Table 3) relative to normal years. However, the areal coverage of growth and reproductive habitats increased by 2% and 47%, respectively, (Figures 3B, 3C; Table 3) for wet years. Conversely, growth and reproductive habitats decreased by 92% and 87%, respectively, during dry years due to increased salinity (Figures 3B, 3C; Table 3). Similarly, overwinter survival habitats increased by 368% during wet years (Figure 4B; Table 3) and decreased by 86% during extremely dry years (Figure 4C; Table 3).

Given the physiological tolerances of Nile tilapia and the range of salinities commonly found in this region, the coastal waters of the Sound do not act as a barrier to dispersal. While seasonal pulses in abundance are likely to occur in the bays and estuaries, establishment of this species is likely limited to freshwater habitats and and low salinity habitats at the river mouths (Figure 5A). Further, under the different scenarios of climate variability (Figure 5B-I), the relative area of these different habitats will likely expand during extremely wet years (e.g., Figure 5D) and contract during extremely dry years (e.g., Figure 5G).

Discussion

The growing effort to model the spread of invasive species [31-34] has highlighted the need for a proactive, predictive approach to invasive species management [35,43]. The time lag between successive stages of the invasion process is not only unpredictable [44] but also hampers our ability to both monitor the spread and mitigate the impacts of biological invasions [45]. By integrating the empirical results of Schofield et al [22] with a predictive framework, we have expedited processes at the population level

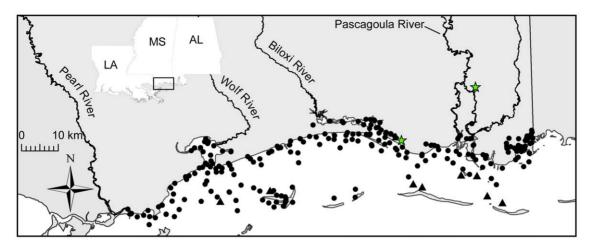


Figure 1. Map of Mississippi Sound and locations of long-term environmental stations used in for salinity projections. Closed circles represent stations that have both summer and winter data while closed triangles only have summer data. The gray stars represent the location of established populations of *Oreochromis niloticus*. doi:10.1371/journal.pone.0041580.g001

that are typically only observable over extended time scales, thus allowing us to proactively predict areas of the Sound that are susceptible to invasion by Nile tilapia. Our fundamental niche projections not only corroborate the 'salt-bridging' hypothesis discussed in Schofield et al. [22] but also highlight that nearshore, low-salinity waters, particularly in the western portion of the Sound, currently provide suitable conditions for establishment.

The present study also highlights the linkage between future precipitation patterns and the potential for Nile tilapia to spread throughout the region. For example, increased precipitation will likely facilitate the spread of Nile tilapia by increasing the areal coverage of habitats where they may establish. Conversely, decreased precipitation may limit the area available for Nile tilapia establishment; however, spread remains possible given that regional salinity patterns will fall within Nile tilapia's physiological limits for survival. It should be noted that our study conservatively approaches the implications of climate change on the spread of Nile tilapia by only considering changes in salinity and treating temperature as a static variable, particularly in the winter. Given the expectation that predicted increases in global temperature [46] will favor invasive species [41,42,47], warming regional temperature will likely have two major impacts on the spread of Nile tilapia. First, northward expansion in river systems becomes more likely as regional air and water temperature increases [48]. Secondly, areas that are not currently projected to promote establishment are likely to become suitable as physiological barriers breakdown during warmer winters.

To date, however, Nile tilapia has primarily been documented in freshwater habitats throughout the region and there have been three confirmed documentations directly in the Sound [49]. While this potentially reflects a discrepancy between fundamental and realized niches by overlooking key habitat characteristics (i.e., sediment type for bower (i.e., nest) formation), we suggest two probable explanations for the lack of observations within the Sound. First, sampling efforts targeting Nile tilapia have been biased towards freshwater habitats [7,25] and routine fisheries-independent monitoring within the Sound uses sampling gear (e.g., long-lining, large mesh gillnets, trawling) that are not likely to capture Nile tilapia. Second, most invasive species exhibit an extended time lag between initial establishment and the onset of rapid population growth and spread [50]. Nile tilapia life history is characterized by low fecundity and high parental investment

[51,52]. Therefore, it may take several generations for populations to reach a level where local resources become limiting and thus warrant movement to new areas. However, there is wealth of evidence indicating that, as a whole, members of the family Cichlidae are fully capable of both moving through and establishing populations in low salinity, coastal waters both within their natural [53] and introduced ranges [54–57]. In Florida, for example, Mayan cichlid (*Cichlasoma urophthalmus*) established in freshwater systems are seeding ephemeral populations in estuarine habitats leading to a general northward expansion of the species into previously un-invaded systems since 1983 [55].

The potential for establishment of Nile Tilapia in the western Sound has much broader implications given the proximity to Louisiana's coastal habitats. Lake Pontchartrain, for example, is a large (1,839 km²), highly altered, shallow, low salinity estuary situated north of New Orleans, Louisiana that receives decreased freshwater inputs from the Mississippi River due to historical modification [58]. Proposed plans to restore freshwater input include periodic opening of flood control structures created by the U.S. Army Corps of Engineers [59,60], which would reduce salinity in the basin by up to 40% [61]. The entrance to Lake Pontchartrain is <5 km from the mouth of the Pearl River and the system already supports the invasive Rio Grande cichlid (Herichthys cyanoguttatus) [57]. Therefore, current salinity patterns are not likely to differ from those in the western Sound. Increasing freshwater input into the basin would increase the probability of Nile tilapia establishment and provide them with a direct connection to adjacent systems, including the Mississippi River. However, restoring natural freshwater flows into Lake Pontchartrain could also aid the recovery of natural predators [62] that could act as a biological control for invasive Nile tilapia [63].

The ecological niche is conceptualized as all the biotic and abiotic factors that affect the expression of a species' distribution and can be further separated into the fundamental and realized niches [64]. Though the focus of this work is to project the fundamental niche of Nile tilapia using salinity and temperature, there are a multitude of biotic and abiotic factors that potentially shape the distribution and spread of this species in the northern GOM. Previous work showed that established Nile tilapia do not compete directly with native sunfishes (Family: Centrarchidae) for food in coastal Mississippi [65] and their aggressive behavior allows them to outcompete other native fishes for space [12]. The

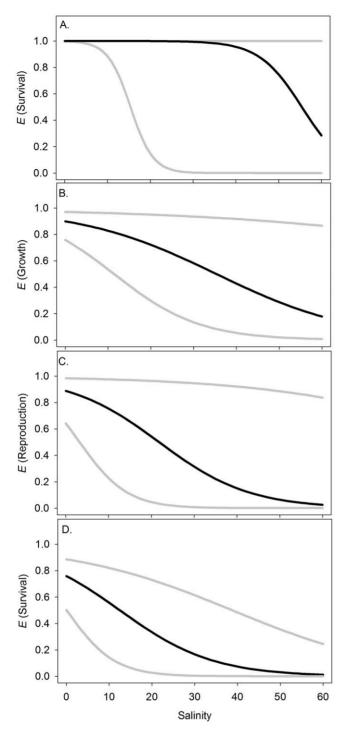


Figure 2. Empirical estimates of the relationships between *Oreochromis niloticus* **biological response variables and salinity.** A) summer survival, B) summer growth, C) summer reproduction, and D) winter survival. The black line indicates penalized maximum likelihood estimate of the logistic response function (Eq. 2); gray lines are the 95% confidence intervals based on the profile of the penalized likelihoods.

doi:10.1371/journal.pone.0041580.g002

spectrum of potential predators of Nile tilapia in the northern GOM is similar to those in their natural range [66] and includes American alligator (Alligator mississippiensis), brown pelicans (Pelecanus occidentalis), and large piscivorous fishes such as alligator gar

Table 1. Model estimates and associated statistics from Firthlogistic regression.

		Upper	Lower	WALD	LRT	
Parameter	Estimate (SE)	95% CI	95% CI	p-value	p-value	R ²
Summer						
Survival					38.3	0.76
a	11.08 (3.28)	19.89	5.84	< 0.0001	< 0.0001	
b	-0.20 (0.063)	-0.11	-0.38	< 0.0001		
Growth					13.48	0.61
a	2.19 (0.59)	3.48	1.14	< 0.0001	0.0002	
b	-0.062 (0.019)	-0.027	-0.10	< 0.0001		
Reproduction					14.18	0.53
a	2.066 (0.88)	4.10	0.58	0.004	< 0.0002	
b	-0.095 (0.033)	-0.041	-0.18	0.001		
Winter						
Survival					23.49	0.55
a	0.89 (0.55)	2.06	0.12	0.008	< 0.0001	
b	-0.012 (0.031)	-0.053	0.18	< 0.0001		

SE=Standard Error, PML=penalized maximum likelihood, WALD=Wald score, LRT=log ratio test. R²=Nagelkerke's R². doi:10.1371/journal.pone.0041580.t001

(Atractosteus spatula) and bull shark (Carcharhinus leucas). However, both alligator gar and bull shark abundances have declined in recent decades [62] and, though possible, it is unlikely that Nile tilapia would experience predation rates exceeding those of native fishes. However, the composition of both coastal [48] and freshwater [67] ichthyofaunal assemblages are expected to change with warming temperatures which may result in unpredictable species interactions.

Other abiotic factors that may be important drivers of Nile tilapia spread include dissolved oxygen, pH, depth and substrate type. Though bottom water hypoxia is a normal occurrence in the northern GOM [68], dissolved oxygen concentrations are generally within the optimal range for Nile tilapia [66]. Further, large-scale hypoxic zones associated with the Mississippi River occur in offshore waters outside of the depth preference for Nile tilapia [66]. The size and location of these hypoxic zones are driven principally by increased nutrient loads and the role of future climate change on these zones is unclear [69]. Conversely, while the pH of coastal draining rivers and backwater areas in the northern GOM [70] is within a tolerable range for Nile tilapia [71], the expectation is that pH will decrease due to ocean acidification [72,73]. Nile tilapia are tolerant of a wide pH range but juvenile mortality is increased in acidic waters (pH \leq 3.0) [71]. Temperature and salinity are the major metabolic modifiers for most tilapiine fishes [71] and, thus, we considered both to be the principal drivers of spread for invasive Nile tilapia in the northern GOM.

Once established, the ecological, evolutionary, and economic impacts of an invasive species can range from negligible to severe [74,75]. However, there is a growing body of work showing that Nile tilapia can alter the function of aquatic systems through eutrophication [76,77], altered trophic dynamics [12], and local extinction of native fish populations [66]. Generalizing the ecological impacts of a single invasive species remains a challenging task given the time required for the manifestation of such impacts [44] and lack of funding in this area [78].

Table 2. Universal kriging results for the predicted mean salinity across 14 years (normal), mean salinity for three extremely wet years (wet) and mean salinity for three extremely dry years (dry) during both summer and winter seasons.

-						Theoretical Range	
Season	N	Model	Nugget	Partial Sill	Total Sill	(km)	Effective Range (km)
Summer							
Normal	227	Exponential	2.56	14.5	17.1	9.28	27.8
Wet	172	Exponential	4.14	16.3	20.4	18.7	56.0
Dry	184	Spherical	1.86	19.2	21.0	10.8	10.8
Winter							
Normal	219	Spherical	5.40	23.2	28.6	20.0	20.0
Wet	176	Gaussian	17.4	16.8	34.2	8.51	14.7
Dry	197	Exponential	0.88	30.2	31.1	6.10	18.3

N is the number of long-term stations used in each analysis. Nugget represents discontinuity at the origin due to microscale effects or measurement error. Total sill is the variance estimate. Theoretical and Effective ranges are the distances at which sampling stations are no longer spatially autocorrelated. doi:10.1371/journal.pone.0041580.t002

Ethics Statement

All animal work conducted in Schofield et al [22] and reproduced in this paper was done in accordance with the 'Guidelines for the Use of Fishes in Research' published by the American Society of Ichthyologists and Herpetologists (http://www.asih.ort/files/fish%20guidelines.doc) and approved by the U.S. Geological Survey, Southeast Ecological Science Center, Institutional Animal Care and Use Committee permit number USGS/FISC 2007-01.

Methods

We constructed a predictive model based on the derived survival, growth, and reproduction data of Nile tilapia exposed to different combinations of salinity and temperature in an experimental setting (see Chronic salinity-tolerance experiment) [22]. Though a full recount of the experiment is beyond the scope of this paper and can be found in Schofield et al. [22], a brief discussion of the experimental design is warranted. Nile tilapia were housed in individual tanks and gradually acclimated (salinity of 5 per

week) to target salinities (0 to 70 in increments of 10) at constant summer (30°C) and winter (14°C) temperatures, reflecting seasonal water conditions in coastal Mississippi. At the time of death or the end of the experiment fish were sacrificed by immersion in an ice water bath, weighed (± 0.1 g), measured (± 0.1 cm), and frozen. For each individual, survival was estimated with a Kaplan-Meier product limit estimator and both growth and spawning preparedness were quantified.

These data were converted to a binary response for logistic regression (see Step 1, Figure S1). Individuals surviving >65% of the total time at their target salinity were classified as 'survived' and growth was quantified as the change in body mass divided by the total number of experimental days (acclimation plus time at target salinity). Relative growth rates were converted to a binary response such that an individual exhibited either positive (net mass gain) or negative (net mass loss) growth during the experiment. For the reproductive measurements, we chose to restrict our analysis to female Nile tilapia because the maternal contributions to offspring can have a large impact on population dynamics and evolutionary

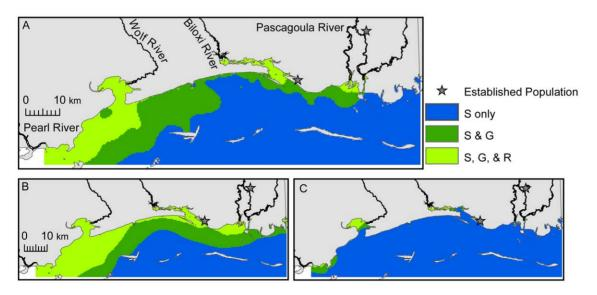


Figure 3. Areas of the Mississippi Sound with the highest probability of *Oreochromis niloticus* survival (S), growth (G), and reproduction (R) during summer months. A) normal years, B) wet years, and C) dry years. doi:10.1371/journal.pone.0041580.g003

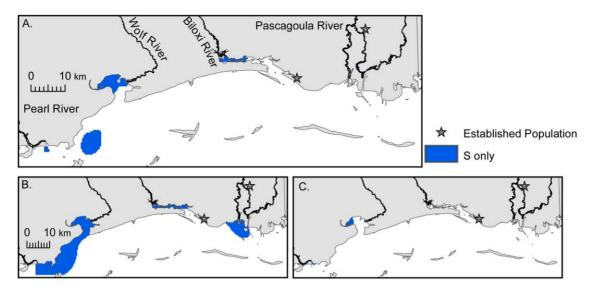


Figure 4. Areas of the Mississippi Sound with the highest probability of *Oreochromis niloticus* survival (S) during winter months. A) normal years, B) wet years, and C) dry years. doi:10.1371/journal.pone.0041580.q004

plasticity of future generations [79,80]. In Schofield et al.'s [22] summer experiment, all female Nile tilapia reared at a salinity \leq 20 had GSI values \geq 1.8 and produced large, vitellogenic oocytes while individuals reared in higher salinities had GSI values <1.8 and showed a marked reduction in vitellogenic oocyte production. Thus, an individual was deemed "spawning capable" or "spawning incapable" if its GSI value was \geq 1.8 or <1.8, respectively. All Nile tilapia in the winter experiment exhibited negative growth and there was no evidence of reproductive development (i.e., GSI<0.75); thus, only survival probabilities were calculated.

We used the logistic regression function (Eq. 1) to model the survival, growth and reproduction probabilities of Nile tilapia from the summer experiment and the survival probabilities for the winter experiment separately:

$$E(y) = \frac{e^{(a+b*X)}}{1 + e^{(a+b*X)}} \tag{1}$$

where E(y) is the probability of a positive outcome in survival, growth or reproduction, a and b are the intercept and slope in the linear link function, respectively, and X is the salinity covariate predictor. Due to both small sample size (summer survival, n = 94; growth, n = 76; reproduction, n = 38; winter survival, n = 70) and

Table 3. Areal coverage (km²) of survival, growth, and reproductive habitats for *Oreochromis niloticus* in the Mississippi Sound for normal salinity years, wet years, and dry years.

	Normal years		Wet years		Dry years	
Parameter	Summer	Winter	Summer	Winter	Summer	Winter
Survival	2.31	0.0763	2.31	0.281	2.31	0.0104
Growth	1.14		1.16		0.0946	
Reproduction	0.329		0.615		0.0438	

All values are ×**10⁴.** doi:10.1371/journal.pone.0041580.t003

'quasi-complete' separation of the experimental data (i.e., perfect correspondence between survival, positive growth, or reproductive capacity and salinity levels), finite parameter estimates did not exist using a GLM framework for logistic procedures [81]. As a result, we used a Firth-logistic regression (FLR) [82] to estimate survival, growth, and reproduction probabilities as a function of salinity for each season separately. The FLR uses a modified score function to split each original binary observation into "response" and "nonresponse" components, thus guaranteeing that each level of the predictor has some dichotomy of response variables and eliminating the problems associated with data separation [83]. It also uses penalized maximum likelihood (PML), carried out iteratively until parameter convergence, to estimate the logistic regression parameters, associated standard errors, and 95% confidence intervals [84]. The significance of each model parameter estimate was evaluated with the Wald score (WALD; z-statistic) and the likelihood ratio test (LRT; χ^2) was used to assess goodness of fit by comparing the full model to the intercept only model. Nagelkerkes's R^2 was calculated for each model with the equation (Eq. 2):

$$R_N^2 = \frac{1 - e^{\left(-\frac{2}{n}*(LL(Full) - LL(Intercept))\right)}}{1 - e^{\left(\frac{2*LL(Full)}{n}\right)}} \tag{2}$$

where e is the base of the natural logarithm, LL(Full) and LL(Intercept) are the penalized log-likelihood's associated with the full and intercept-only models, and n is the sample size [85]. All analyses were done using the logistf package in R [86] at a significance level of 0.05.

Seasonal salinity patterns in the Sound were examined from surface salinity and temperature data acquired from long-term data sets collected by various state and federal agencies in coastal Mississippi since 1973. Though each agency sampled at different temporal and spatial scales, we organized the data into a single relational database for continuously monitored stations. The database was checked for errors (e.g., out of range values) and then queried by temperature to generate salinities corresponding to Schofield et al.'s [22] summer $(30\pm2.5^{\circ}\text{C})$ and winter $(14\pm2.5^{\circ}\text{C})$ temperature conditions. For each season, we generated 3 data sets: 1) mean salinity across 14 years (1 January1992)

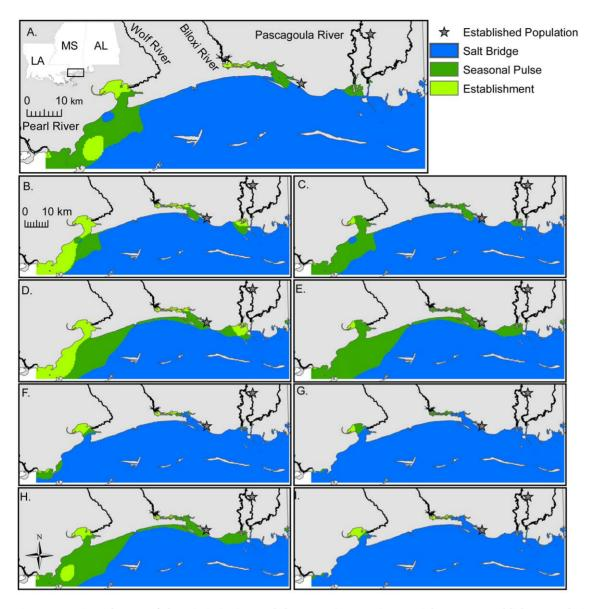


Figure 5. Projected areas of the Mississippi Sound that *Oreochromis niloticus* might use to establish a population (survive, grow, reproduce, and overwinter), pulse seasonally in abundance (survive, grow, reproduce, but not overwinter), or use as a salt bridge between adjacent freshwater systems (Survive and possibly grow, but reproduction and overwintering are unlikely). Each panel is for the following scenario: A) normal summer and normal winter, B) normal summer and wet winter, C) normal summer and dry winter, D) wet summer and wet winter, E) wet summer and dry winter, F) dry summer and wet winter, G) dry summer and dry winter, H) wet summer and normal winter, and I) dry summer and normal winter. doi:10.1371/journal.pone.0041580.g005

through 15 March 2011) for both summer (227 stations) and winter (219 stations) conditions (Figure 1), hereafter normal salinity; 2) mean salinity for three extremely wet years during summer (1997, 2001, and 2003; Figure S1A, 1B; 172 stations) and winter (1998, 2004, 2009; S1C, 1D; 176 stations) conditions; and 3) mean salinity for three extremely dry years during summer (1996, 2000, 2006; Figure S1A, 1B; 184 stations) and winter (1999, 2000, 2007; S1C, 1D; 197 stations) conditions. River discharge data was attained from the US Geological Survey (USGS; http://waterdata.usgs.gov/nwis/rt) and wet and dry years were selected based on abnormally high or low mean discharge, respectively, during the summer and winter months for the Pearl, Wolf, Biloxi, and Pascagoula rivers (Figure S2) and maximized spatial coverage for each data set. The latter two data sets were used to examine

how climate variability might impact the fundamental niche and potential spread of Nile tilapia.

Universal kriging was used to interpolate salinity between sampling stations in the Sound (4,792 km²) for each data set (see Step 2, Figure S1). Kriging is a group of geostatistical techniques that uses a set of linear regression routines to construct statistically optimal interpolation of a regionalized variable at unobserved locations (hereafter location) from spatially explicit samples (hereafter stations). Each interpolated value in a given location (0.16 km² cell) is a weighted mean of the salinity at each sample (Figure 1) where the weights are based on the fitted semivariogram model derived from sampled values and the spatial configuration of the sampling stations. Due to an expected spatial trend for observed salinity (i.e., salinity decreased toward river mouths)

within the Sound, we chose universal kriging. Universal kriging assumes the following model (Eq. 3):

$$Z(s) = \mu(s) + \varepsilon(s) \tag{3}$$

where Z is the interpolated salinity at location s, μ is the deterministic drift or trend modeled as a linear regression from geographic coordinates (WGS84 UTM 16 N projection), and ε is a stationary random variable that accounts for the spatial autocorrelation among sampling locations. We used the spherical, exponential, and Gaussian semivariogram models [87] to account for spatial autocorrelation and the model with the lowest sum of squares error was selected for salinity interpolation. For each semivariogram, we estimated the nugget, sill, and spatial range. The nugget represents a discontinuity at the origin due to microscale effects or measurement error [88]. The total sill is the sum of nugget effect and partial sill, and represents an estimate of the variance. The range denotes the distance at which the semivariogram reaches the sill, beyond which, there exists minimum spatial autocorrelation in the data of interest (e.g., salinity). For the exponential and Gaussian models, the semivariogram increases asymptotically toward its sill, so we calculated the effective range, defined as the distance at which the semivariance value achieves 95% of the sill. For the exponential and Gaussian models, the effective range is defined as the theoretical range multiplied by 3 and $\sqrt{3}$, respectively. For the spherical model, the effective range is the theoretical range. Kriging was performed in R using gstat package, and the results were imported to ArcGIS 10.0 (ESRI 2009) for projecting the fundamental niche of Nile tilapia.

The derived predictive models (i.e., logistic regression) were applied to the whole Sound using interpolated salinity at each location as the covariate predictor (see Step 3, Figure S1). The simulation results were probabilities of survival, growth and reproduction in summer and probability of survival in winter. The locations with the probability of survival >0.95, probability of positive growth >0.70, and probability of reproduction >0.50 were classified as survival, growth, and reproduction habitats, respectively. Threshold values for each projection were selected at a level that realistically represented the results of Schofield et al. [22]. These were then projected for each season and used to compare changes in spatial coverage of those habitats between normal salinity years and extremely wet or dry years. The areal coverage of each habitat was calculated by multiplying the number of predicted cells by the spatial resolution of the salinity projections (0.16 km²). Further, we combined the seasonal habitat projections into a series of maps (see Step 4, Figure S1) in order to identify 1) areas of the Sound that promote survival, growth, and reproduction in the summer and where overwinter survival was most likely (the highest probability of establishment), 2) areas of the Sound where seasonal pulses in abundance might occur (i.e., survival, growth, and reproduction in the summer but not likely to

References

- 1. Kurien J (2005) Responsible fish trade and food security. Rome: FAO.
- Subasinghe R, Soto D, Jia J (2009) Global aquaculture and its role in sustainable development. Rev Aquac 1: 2–9. Doi: 10.111/j.1753-5131.2008.01002.x.
- Worm B, Hilborn R, Baum JK, Branch TA, Collie JS, et al. (2009) Rebuilding global fisheries. Science 325: 578–585.
- De Silva SS, Soto D (2009) Climate change and aquaculture: Potential impacts, adaptation and mitigation. In: Cochrane K, De Young C, Soto D, Bahri T, editors. Climate Change Implications for Fisheries and Aquaculture: Overview of Current Scientific Knowledge. Rome: FAO.
- Goldburg RJ, Elliott MS, Naylor RL (2002) Marine aquaculture in the United States. Environmental Impacts and Policy Options. Arlington, VA: Pew Oceans Commission.

overwinter), and 3) areas of the Sound that most likely function as a 'salt-bridge' between river systems (i.e., Nile tilapia can survive in the summer, but are not capable of spawning and overwintering is unlikely). A single projection indicating the highest probability of each area was generated for every seasonal combination of normal, wet, and dry years.

Supporting Information

Figure S1 Sketch diagram of the different steps and analyses performed in this study. Long-term salinity and temperature data were complied from various state and federal agencies in coastal Mississippi since 1973.

(TIF)

Figure S2 Mean (± Standard Error) discharge for the 4 major, coastal draining rivers in Mississippi. Summer (A,B) and winter (C,D) river discharge for the Pascagoula and Pearl (A and C) and Wolf and Biloxi (B and D) rivers. Data acquired from real-time river monitoring. H and L indicate years used to generate salinity distributions for unseasonably wet and dry years, respectively. (TIF)

Figure S3 Predicted salinity during the summer (May thru September) for the Mississippi Sound. A) normal years, B) wet years, and C) dry years. (TIF)

Figure S4 Predicted salinity during the winter (November thru February) for the Mississippi Sound during A) normal years, B) wet years, and C) dry years.

Figure S5 Projected probabilities of *Oreochromis niloticus* A) survival, B) growth, and C) reproduction in the Mississippi Sound during the summer. (TIF)

Figure 86 Projected probabilities of *Oreochromis niloticus* survival in the Mississippi Sound during the winter.

(TIF)

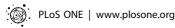
Acknowledgments

We would like to thank the United States Geological Survey, Mississippi's Departments of Environmental Quality and Marine Resources, and the Center for Fish Res and Development at the University of Southern Mississippi for providing us with long-term temperature and salinity data.

Author Contributions

Conceived and designed the experiments: MRL MSP NBP WTS PJS. Performed the experiments: PJS. Analyzed the data: MRL WW MSP PJS. Contributed reagents/materials/analysis tools: PJS MSP WTS. Wrote the paper: MRL WW MSP NBP WTS PJS.

- Hubbs C (1968) An opinion of the effects of cichlid release in North America. Trans Am Fish Soc 97:197–198.
- Peterson MS, Slack WT, Woodley CM (2005) The occurrence of nonindigenous Nile tilapia, Oreochromis niloticus, in coastal Mississippi, USA: ties to aquaculture and thermal effluent. Wetlands 25:112–121.
- Miller RR, Williams JD, Williams JE (1989) Extinction of North American fishes during the past century. Fisheries 13:22–38.
- Lotze HK, Lenihan HS, Bourque BJ, Bradbury RH, Cooke RG, et al. (2006) Depletion, degradation, and recovery potential of estuaries and coastal seas. Science 312:1806–1809.



- Lodge DM, Wiliams S, MacIsaac HJ, Hayes KR, Leung B, et al. (2006) Biological invasions: recommendations for U.S. policy and management. Ecol Appl 16:2035–2054.
- Lovell SJ, Stone SF, Fernandez L (2006) The economic impacts of aquatic invasive species: A review of the literature. Agricultural and Resource Economics Review 35: 195–208.
- Martin CW, Valentine MM, Valentine JF (2010) Competitive interactions between invasive Nile tilapia and native fish: the potential for altered trophic exchange and modification of food webs. PLoS One, e14395.417 doi:10.1371/ journal.pone.0014395.
- 13. Canonico-Hyde G (2011) Tilapias in aquaculture: the need for invasion science in decision making to protect and sustain biodiversity. In: Taylor WW, Lynch AG, Schechter MG, editors. Sustainable Fisheries: Multi-Level Approaches to a Global Problem. Bethesda: American Fisheries Society. pp. 113–124.
- Rahel FJ (2007) Biogeographic barriers, connectivity and homogenization of freshwater faunas: it's a small world after all. Freshw Biol 52: 696–710. doi:10.1111/J.1365-2427.2006.01708.X.
- Hulme PE (2009) Trade, transport and trouble: managing invasive species pathways in an era of globalization. J Appl Ecol 46:10–18.
- Naylor RL, Williams SL, Strong DR (2001) Aquaculture a gateway for exotic species. Science 294:1655–1656. doi:10.1126/SCIENCE.1064875.
- McAndrew BJ (2000) Evolution, phylogenetic relationships and biogeography. In: Beveridge MCM, McAndrew BJ, editors. Tilapias: Biology and Exploitation. Dordrecht: Kluwer Academic Publishers. pp. 1–32.
- Casal MVC (2006) Global documentation of fish introductions: the growth in crises and recommendations for action. Biol Invasions 8:3–11. doi:10.1007/ \$10530-005-0231-3.
- Molnar JL, Gamboa RL, Revenga C, Spalding MD (2008) Assessing the global threat of invasive species to marine biodiversity. Front Ecol Environ 6: 485–492.
- Seehausen O (2006) African cichlid fish: a model system in adaptive radiation research. Proc R Soc B 273: 1987–1998.
- Blanco JA, Narváez Baradnica JC, Viloria EA (2007) ENSO and the rise and fall of a tilapia fishery in northern Columbia. Fish Res 88:100–108. doi:10.1016/ J.FISHRES.2007.07.015.
- Schofield PJ, Peterson MS, Lowe MR, Brown-Peterson NJ, Slack WT (2011) Survival, growth and reproduction of nonindigenous Nile tilapia (*Oreochromis niloticus* (Linnaeus, 1758)). I. Physiological capabilities to various temperatures and salinities. Mar Freshw Res 62: 439–449.
- Ridha MT (2008) Preliminary observation on salinity tolerance of three sizes of the GIFT and non-improved strains of the Nile tilapia *Oreochromis niloticus*. Eur J Sci Res 24: 373–377.
- Brummett RE, Ponzoni RW (2009) Concepts, alternatives, and environmental considerations in the development and use of improved strains of tilapia in African aquaculture. Rev Fish Sci 17:70–77. doi:10.1080/10641250802083174.
- Grammer GL, Slack WT, Peterson MS, Dugo MA (2012) Nile tilapia Oreochromis niloticus (Linnaeus, 1758) establishment in temperate Mississippi, USA: multiyear survival confirmed by otolith ages. Aquat Invasions 7: (in press).
- Genovesi P (2007) Limits and potentialities of eradication as a tool for addressing biological invasions. In: Nentwig, W, editor. Berlin: Springer Verlag. pp. 385– 403.
- Walther GR, Post E, Convey P, Menzel A, Parmesan C, et al. (2009) Ecological responses to recent climate change. Nature 416: 389–395.
- Brown JA, Scott DM, Wilson RW (2007) Do estuaries act as saline bridges to allow invasion of new freshwater systems by nonindigenous fish species? In: Gherardi F, editor. Biological Invaders in Inland Waters: Profiles, Distribution and Threats. Dordrecht: Springer. pp. 401–414.
- Hellmann JJ, Byers JE, Bierwagen BG, Dukes JS (2008) Five potential consequences of climate change for invasive species. Cons Biol 22: 534–543. doi:10.1111/j.1523-1739.2008.00951.x.
- Blackburn TM, Pyšek P, Bacher S, Carlton JT, Cuncan DP, et al. (2011) A proposed unified framework for biological invasions. Trends in Ecology and Evolution 26:333–339.
- 31. Reeves SA, Usher MB (1989) Application of a diffusion model to the spread of an invasive species: The coypu in Great Britain. Ecol Modell 47: 217–232.
- Hastings A (1996) Models of spatial spread: A synthesis. Biological Conservation 78: 143–148.
- Holway DA (1998) Factors governing rate of invasion: A natural experiment using Argentine ants. Oecologia 115: 206–212.
- De Vaney SC, McNyset KM, Williams JB, Peterson AT, Wiley EO (2009) A tale
 of four "Carp": Invasion potential and ecological niche modeling. PLoS One 4:
 e5451. doi:10.1371/journal.pone.0005451.
- Hobbs RJ, Mooney HA (1998) Broadening the extinction debate: Population deletions and additions in California and western Australia. Conserv Biol 12: 271–283.
- Kearney M, Porter WP (2009) Mechanistic niche modeling: combining physiological and spatial data to predict species' ranges. Ecol Lett 12: 334– 350. doi: 10.1111/j.1461-0248.2008.01277.x.
- Guisan A, Graham CH, Elith J, Huettmann F, NCEAS Species Distribution Modelling Group. (2007) Sensitivity of predictive species distribution models to change in grain size. Divers Distrib 13: 332–340.
- Hanberry BB, He HS, Dey DC (2012) Sample sizes and model comparison metrics for species distribution models. Ecol Modell 227: 29–33.

- Cheung WWL, Lam VWY, Sarmiento JL, Kearney K, Watson R, et al. (2010)
 Large-scale redistribution of maximum fisheries catch potential in the global ocean under climate change. Glob Chang Biol 16: 24

 –35.
- Girvetz EH, Zganjar C, Raber GT, Maurer EP, Kareiva P, et al. (2009) Applied Climate-Change Analysis; The Climate Wizard Tool. PLoS One 4(12): e8320.
- Dukes JS, Mooney HA (1999) Does global change increase the success of biological invaders? Trends in Ecology and Evolution 14: 135–139.
- Thuiller W, Richardson DM, Midgley GF (2007) Will climate change promote alien invasions? In: Nentwig W, editor. Biological Invasions. Berlin: Springer Verlag. Pp. 197–211.
- Genovesi P, Scalera R, Brunel S, Roy D, Solarz W (2010) Towards an early warning and information system for invasive alien species (IAS) threatening biodiversity in Europe. Copenhagen: European Environment Agency.
- Leprieur F, Brosse S, García-Berthou E, Oberdorff T, Olden JD, et al. (2009) Scientific uncertainty and the assessment of risks posed by non-native freshwater fishes. Fish and Fisheries 10: 88–97.
- Genovesi P (2005) A strategy to prevent and mitigate the impacts posed by invasive alien species in Europe. Biol Invasions 6: 145–147.
- Intergovernmental Panel on Climate Change (2007) Climate change 2007: the physical science basis. Contribution of Working Group I to the fourth assessment report of the IPCC. Cambridge: Cambridge University Press.
- Gritti ESB, Smith B, Sykes MT (2006) Vulnerability of Mediterranean Basin ecosystems to climate change and invasion by exotic plant species. J Biogeog 33: 145–157
- Fodrie FJ, Heck KL, Powers SP, Graham W, Robinson KL (2009) Climaterelated, decadal-scale assemblage changes of seagrass-associated fishes in the northern Gulf of Mexico. Glob Chang Biol 16: 48–59.
- Roberts ME (Personal Communication) Mississippi Museum of Natural Science, Iackson, MS.
- Crooks JA (2005) Lag times and exotic species: the ecology and management of biological invasions in slow motion. Ecoscience 12: 316–329.
- Turner GF, Robinson RL (2000) Reproductive biology, mating systems and parental care. In: Beveridge MCM, McAndrews BJ, editors. Tilapias: biology and exploitation. pp. 33–58.
- Peterson MS, Slack WT, Brown-Peterson NJ, McDonald JL (2004) Reproduction in non-native environments: establishment of the Nile Tilapia Oreochromis niloticus in coastal Mississippi watersheds. Copcia 4: 842–849.
- Whitfield AK, Blaber JM (1979) The distribution of the freshwater chichlid Sarotherodon mossambicus in estuarine systems. Environ Biol Fishes 4: 77–81.
- Burger J, Cooper K, Gochfeld DJ, Saliva JE, Safina C, et al. (1992) Dominance of *Tilapia mossambic*, an introduced fish species, in three Puerto Rican estuaries. Estuaries 15: 239–245.
- Adams AJ, Wolfe RK (2007) Occurrence and persistence of non-native Cichlasoma urophthalmus (Family Cichlidae) in estuarine habitats of south-west Florida (USA): environmental controls and movement patterns. Mar Freshw Res 58: 921–930.
- Idelberger CF, Stafford CJ, Erickson SE (2011) Distribution and abundance of introduced fishes in Florida's Charlotte Harbor estuary. Gulf Carrib Res 23: 13– 29
- Lorenz OT, O'Connell MT (2011) Establishment and post-hurricane survival of the non-native Rio Grande cichlid (*Herichthys cyanoguttatus*) in the greater New Orleans metropolitan area. Southeastern Naturalist 10: 673–686.
- Lopez JA (2009) The environmental history of human-induced impacts to the Lake Pontchartrain Basin in southeastern Louisiana since European settlement. J Coast Res 54: 1–11.
- Lane RR, Day JW, Kemp JP, Demcheck DK (2001) The 1994 experimental opening of the Bonnet Carré Spillway to divert Mississippi River water into Lake Pontchartrain, Louisiana. Ecol Eng 17: 411–422.
- Gramling C (2012) Rebuilding wetlands by managing the muddy Mississippi. Science 335: 521–521.
- Georgiou IY, McCorquodale JA, Shindler J, Retana AG, FitzGerald DM, et al. (2009) Impact of multiple freshwater diversions on the salinity distribution in the Ponchartrain estuary under tidal forcing. J Coast Res 54: 59–70.
- O'Connell MT, Shepherd TD, O'Connell MU, Myers RA (2007) Long-term declines in two apex predators, bull sharks (Carcharhimus leucas) and alligator gar (Atractosteus spatula), in Lake Pontchartrain, an oligohaline estuary in southeastern Louisiana. Estuaries Coast 30: 567–574.
- Ianni RC (2011) Monitoring diets and growth rates of native predatory fish stocked to suppress non-native tilapia. MS Thesis, Nicholls State University, Thibodaux, Louisiana.
- Hutchinson GE (1957) Concluding remarks. Cold Spring Harbor Symposium on Quantitative Biology 22: 414

 –427.
- Peterson MS, Slack WT, Waggy GL, Finley J, Woodley CM, et al. (2006) Foraging in non-native environments: comparison of Nile tilapia and three cooccuring native centrarchids in invaded coastal Mississippi watersheds. Environ Biol Fish 76: 283–301.
- Lowe-McConnell RH (2000) The role of tilapias in ecosystems. In: Beveridge MCM, McAndrew BJ, editors. Tilapias: Biology and Exploitation. Dordrecht: Kluwer Academic Publishers. pp. 129–162.
- Mulholland PJ, Best GR, Coutant CC, Horngerger GM, Meyer JL, et al. (1997)
 Effects of climate change on freshwater ecosystems of the south-eastern United
 States and the Gulf coast of Mexico. Hydrol Process 2: 949–970.
- Engle VD, Summers JK, Macauley JM (1999) Dissolved oxygen conditions in northern Gulf of Mexico estuaries. Environ Monit Assess 57: 1–20.



- 69. Bianchi TS, DiMarco SF, Cowan JH, Hetland RD, Chapman P, et al. (2010) The science of hypoxia in the northern Gulf of Mexico: A review. Sci Total Environ 408: 1471–1484.
- Rakocinski CF, Peterson MS, VanderKooy SJ, Crego GJ (1997) Biodiversity patterns of littoral tidal river fishes in the Gulf coastal plain region of Mississippi. Gulf Mex Sci 1: 2–16.
- Ross LG (2000) Environmental physiology and energetics. In: Beveridge MCM, McAndrew BJ, editors. Tilapias: Biology and Exploitation. Dordrecht: Kluwer Academic Publishers. pp. 89–128
- Caldeira K, Wickett ME (2003) Anthropogenic carbon and ocean pH. Science 424: 365.
- Feely RA, Sabine CL, Lee K, Berelson W, Kleypas J, et al. (2004) Impact of anthropogenic CO2 on the CaCO3 system in the oceans. Science 305: 363–366.
- Ricciardi A, Kipp R (2008) Predicting the number of ecologically harmful species in an aquatic system. Divers Distrib 14: 374–380.
- Cucherousset J, Olden JD (2011) Ecological impacts of non-native freshwater fishes. Fisheries 36: 215–230.
- Starling FLRM, Lazzaro X, Cavalcanti C, Moreira R (2002) Contribution of omnivorous tilapia to eutrophication of a shallow tropical reservoir: evidence from a fish kill. Freshw Biol 47: 2443–2452.
- Figueredo CC, Giani A (2005) Ecological interactions between Nile tilapia (Oreochromis niloticus) and the phytoplanktonic community of the Furnas Reservoir (Brazil). Freshw Biol 50: 1391–1403.

- Coblentz BE (1990) Exotic organisms: a dilemma for conservation biology. Cons Biol 4: 261–265.
- McCormick MI (2006) Mothers matter: crowding leads to stressed mothers and smaller offspring in marine fish. Ecology 87:1104

 –1109.
- Gagliano M, McCormick MI (2007) Maternal condition influences phenotypic selection on offspring. J Anim Ecol 76: 174–182. doi:10.1111/j.1365-2656.2006.01187.x.
- 81. Albert A, Anderson JA (1984) On the existence of maximum likelihood estimates in logistic regression models. Biometrika 71: 1–10.
- Firth D (1993) Bias reduction of maximum likelihood estimates. Biometrika 80: 27–38.
- Heinze G, Schemper M (2002) A solution to the problem of separation in logistic regression. Stat Med 21: 2409–2419. Doi: 10.10002/sim.1047.
- Bull SB, Lewinger JB, Lee SSF (2007) Confidence intervals for multinomial logistic regression in sparse data. Stat Med 26: 903–918.
- Tabachnick BG, Fidell LS (2001) Using Multivariate Statistics. Boston: Allyn and Bacon.
- 86. R Development Core Team (2008) R: A language and environment for statistical computing. Vienna, Austria: R Foundation for Statistical Computing.
- Griffith DA, Layne LJ (1999) A casebook for spatial statistical analyses: a compliation of analyses of different thematic data sets. Oxford, UK: Oxford University Press.
- 88. Wester K, Oliver MA (2007) Geostatistics for Environmental Scientists. Second Edition. John Wiley & Sons, LTD. West Sussex, England.